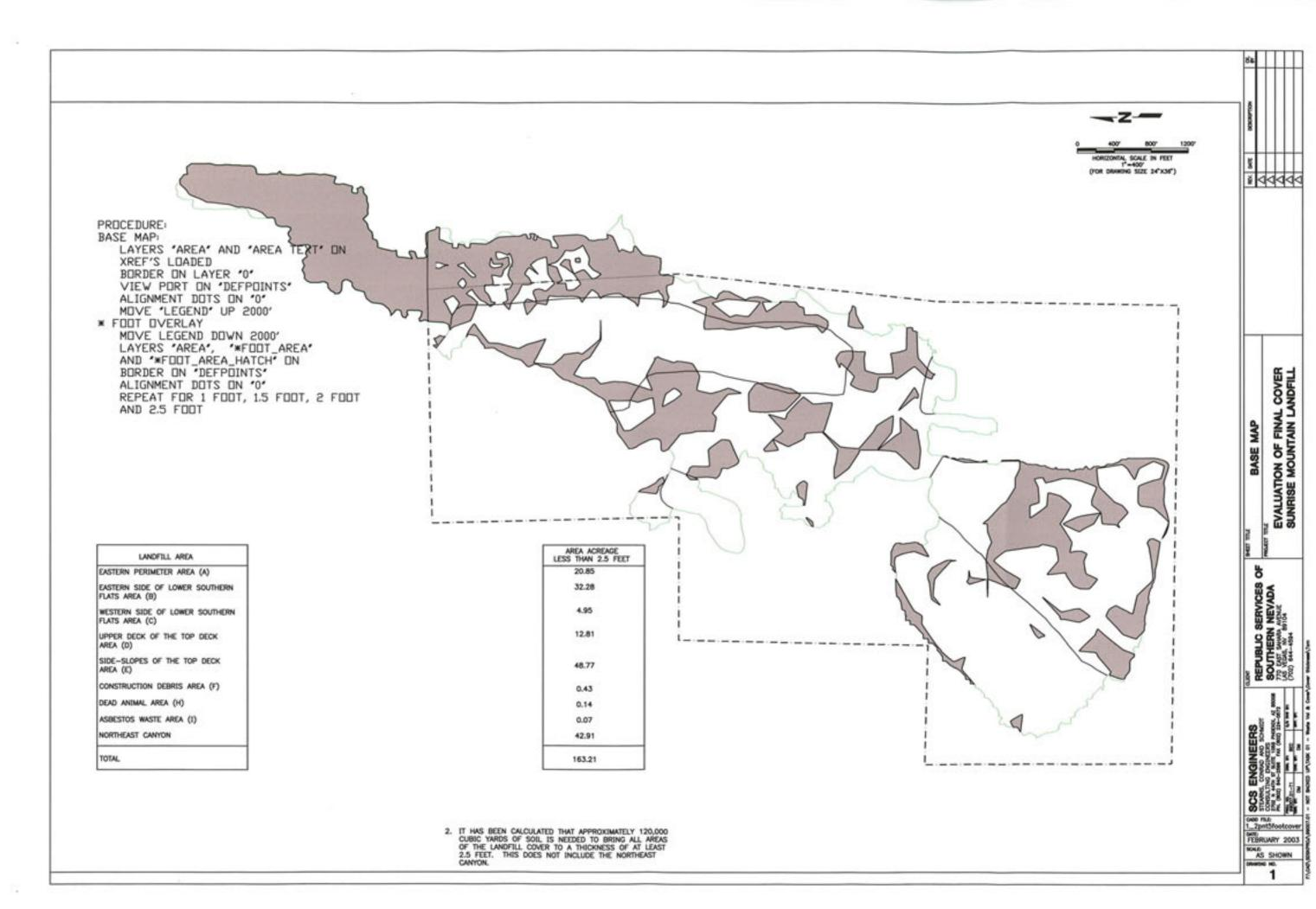
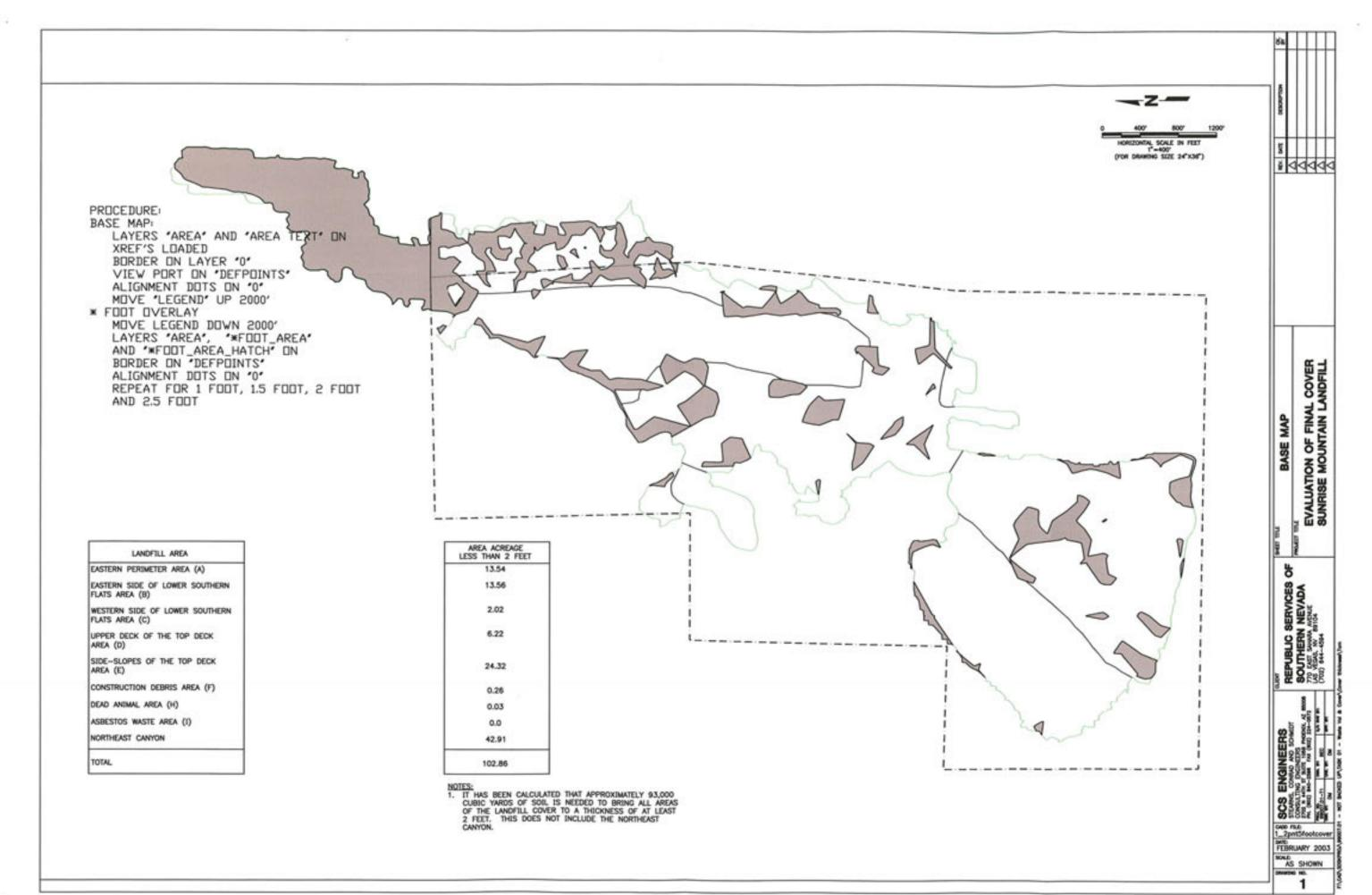
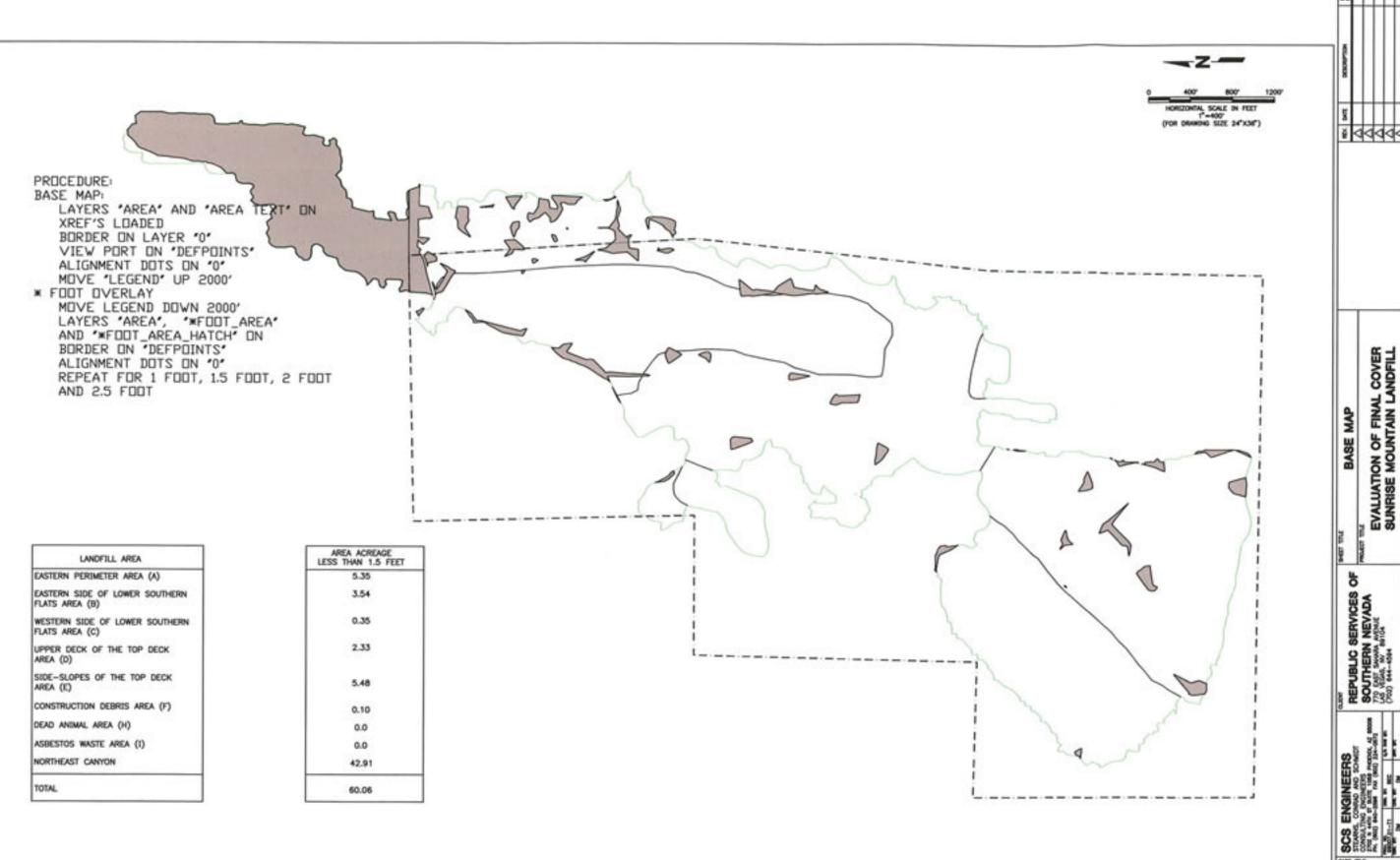
US ERA ARCHIVE DOCUMENT

ATTACHMENT 3

Existing Cover Soil Depth Map

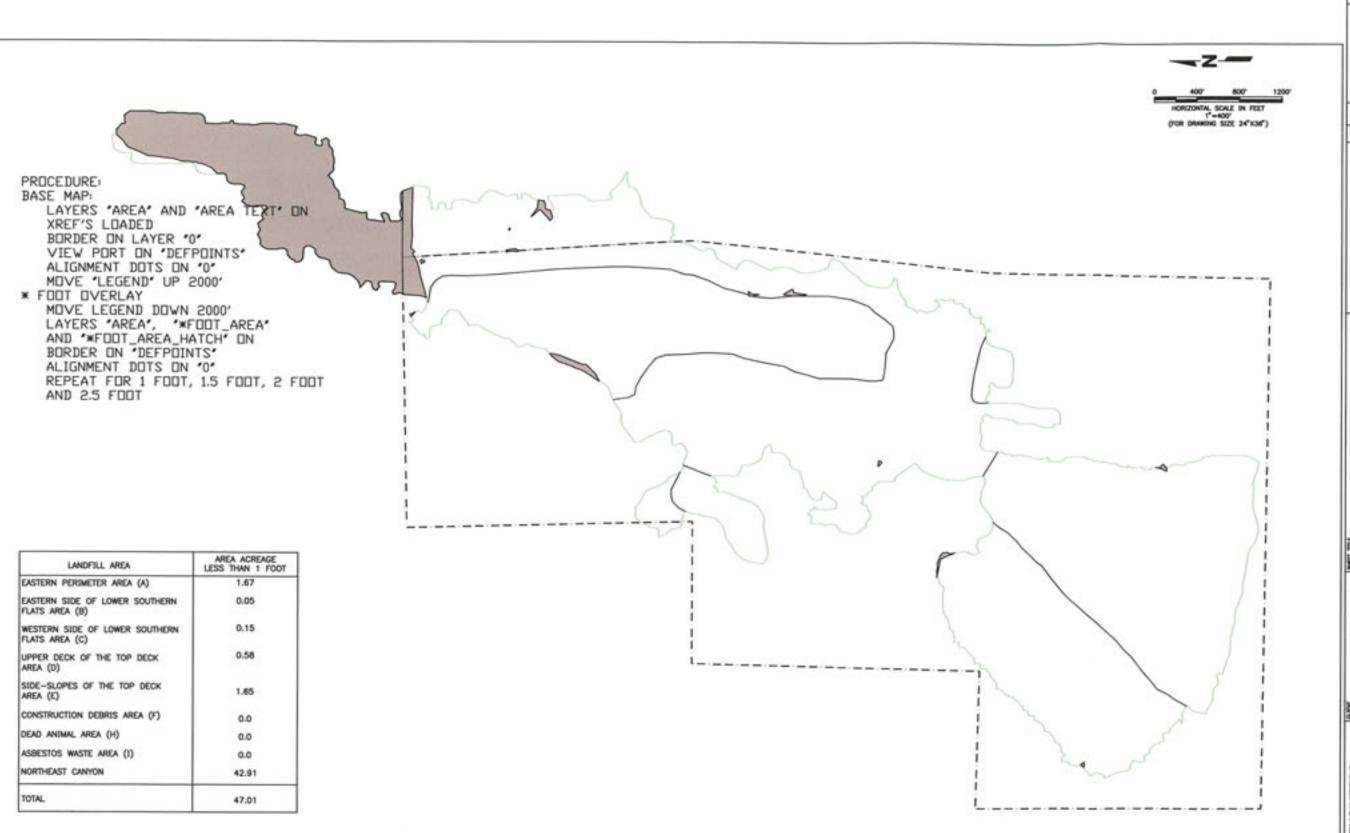






ONE PLE ONE PLE 1_2pet5feetcover DRE FEBRUARY 2003 TOKE AS SHOWN

1



SCS ENGINEERS
STUDIES, CONSUMERS, CONSUMERS,

EVALUATION OF FINAL COVER SUNRISE MOUNTAIN LANDFILL

GNE FILE 1_2pnt5footcover DATE FEBRUARY 2003 NOAE AS SHOWN

DRAWING