US ERA ARCHIVE DOCUMENT



Jackson Rancheria Dalton Road Project

Introduction

Jackson Rancheria Environmental
Compliance Manager – Michael J. Fallon

 Jackson Rancheria – Located in the Foothills east of Sacramento on the western slope of the Sierra Nevada Mountains

Introduction - Continued

Location



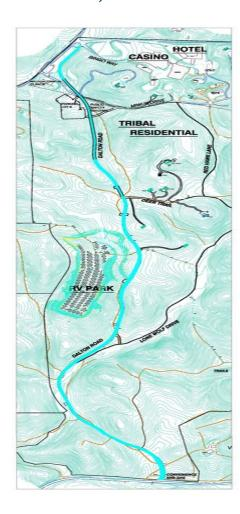
Dalton Road Project

- The Tribe wanted to connect Highway 88 to the Casino by creating a arterial type access
- Create access to other portions of the Rancheria that were previously inaccessible
- Enable further development of the property for future growth.
- Start enterprises that support and functionly work to enhance the Casino.

Dalton Road Project

- 2.12 miles from Highway 88 to the Casino
- Crossed a number of ephemeral drainages
- Crossed one perennial drainage
- Required the dredge and fill of a small wetland
- Undergrounding of overhead utilities
- Removal of a large number of Oaks, Pines and under brush
- Numerous cut and fill slopes

Dalton Road Project



Project Shut down

- Project broke ground in late 2003
- Winter 2003/2004 County received a complaint about water quality in Jackson Creek – Several projects under construction in the area offsite.
- County referred complaint to the state; state attempted an inspection and threatened to notify U.S. EPA
- After state inspection, state notified U.S. EPA
- EPA and Army Corps found 32 separate CWA 404 violations some not part of the Dalton Road project – No CWA 404 or 401 authorizations.
- No Stormwater controls in place
- No environmental reviews, NEPA
- No environmental permits/approvals 404, 401, 1602, CGP Stormwater, ESA

Enforcement Action

- Stopped project
- Negotiated the enforcement penalties
 - Hired competent consultant
 - 5 year mitigation plan
 - Restore impacted drainages
 - Protect impacted drainages in perpetuity
 - Stewardship Plan
 - Purchased mitigation credits for impacts
- Unable to restart project without permits
- Corps unwilling to give permit until mitigation plan was in place

Getting The Project Going Again

- Obtained 404/401 permit for wetland area
- Used large arched culverts to span the corps jurisdiction
- Obtained 1603 permit
- Conducted ESA surveys
- Developed a CGP SWPPP and Caltrans SWPPP
- Organized project
- Systematically conducted the project

Dalton Road BMPs -Culverts


- Arched Culverts
- 7 Crossings (Culverts) All Different Sizes
- Each Crossing was constructed onsite based on the drainage dimensions
- Clear spanned seasonal drainages
- Protected drainage from construction impacts
- Unintentionally Created Deer and Animal Crossings





Dalton Road BMPs









Dalton Road BMPs

- Erosion Control
 - Silt fence
 - Sedimentation ponds
 - Dewatering
 - Wattles





Dalton Road BMPs









Dalton Road BMPs – Silt Fence










Dalton Road BMPs - Hydroseeding









Dalton Road BMPs - Other









Dalton Road-Success

- In the end, the project was successful the Tribe got its road.
- 2 years behind schedule
- 5 million over budget
- Continued EPA oversight
- Poor public perception
- Lessons learned
 - Slow Down
 - Assemble and organize your project team
 - Assess the environmental needs
 - Hire competent consultants/engineers
 - Contractors are not consultants or engineers