

U.S. Environmental Region 9 O		SPCC PHOT	OGRAPHIC LOG
Facility Name & Location: ALLENCO ENERGY LOS	ANGELES CA	Photographer: WITUL	Camera: CANON SX230
Dates PhotographsWere Taken:11/6/2013Photo No.Time:11045*	R		
Direction Photo Taken: N Photo Description:	10 martin		
EXTERIOR OF WATER INJECTION PUMP HOUSE. TRENCH SUMP UNDER GRATING.			
NOTE: CAMERA NOT SET FOR PST			
			11/06/2013 11:45

Photo No.Time:
10472Joint ControlDirection Photo
Taken:
ENE

Photo Description:

PORTABLE CONTAINERS OF INHIBITORS (e.g. CORROSION) IN SECONDARY CONTAINMENT



WITUL		
Photo No.	Time:	
3	1048	
Direction P	hoto	
Taken:		
Ν		
Dhata Daar	rintion.	
Photo Desc	ription:	
ADDITIONAL INHIBITOR C IN SECONDA CONTAINME	ONTAINERS	
		Provide The
		The Water of the









Photographer: WITUL	A Stand Marine Strand
Photo No. Time: 7 1052	
Direction Photo Taken: W	
Photo Description:	
AREAS OF DISCOLORATION, POSSIBLY WEEPING FROM HISTORICAL EVENT, OR SEEPAGE FROM BEYOND WALL. HYDRAULIC OIL TANKS AT RIGHT OF IMAGE.	
	11/06/2013 11:52

Ś



Photograph WITUL	ner:	
Photo No. 9	Time: 1054	
Direction P Taken: NE	hoto	
Photo Desc	ription:	
WELL GALLE ENTRANCE / TRANSFER F RIGHT.	AND	
		11/06/2013 11:54



Photograph WITUL	ner:	
Photo No. 11	Time: 1101	
Direction P Taken: E	hoto	
Photo Desc	ription:	
WELL PIPINO		



Photo No. 12	Time: 1102
Direction Ph Taken: W	ioto
Photo Desci	ription:
TRENCH PUN GALLERY TRI	



 Photographer:

 WITUL

 Photo No.
 Time:

 13
 1104

 Direction Photo

 Taken:
 S

 Photo Description:

 TRENCH PUMP IN WELL

 GALLERY TRENCH



Photo No.	Time:
14	1105
••	
Direction Ph	oto
Taken:	
S	
Photo Desci	ription:
TRENCH PUM	
GALLERY TR	
0/	



 Photographer:

 WITUL

 Photo No.
 Time:

 15
 1106

 Direction Photo

 Taken:
 W


 Photo Description:


 PIPING SUPPORTS IN


 WELL GALLERY



	Times
Photo No.	Time:
16	1107
Direction Ph Taken: S	
Photo Desci	ription:
LUMBER USE	DAS
PIPING SUPP	-
WELL GALLE	RY








WITUL Photo No. Time: 19 1120 Direction Photo Taken: E Photo Description: PHOTO OF TANK FARM CONTAINMENT AREA;

Photographer:

CONTAINMENT AREA; VIEW INCLUDES LOCATION WHERE H2S DANGER SIGN HAD PREVIOUSLY BEEN ON RAILING






Photographer: WITUL	
Photo No. Time: 21 1125	
Direction Photo	
Taken:	
E	
Photo Description:	
FREE WATER KNOCK OUT TANK – CAPACITY 500 BBLS (21,000 GAL) PER SPCC PLAN.	

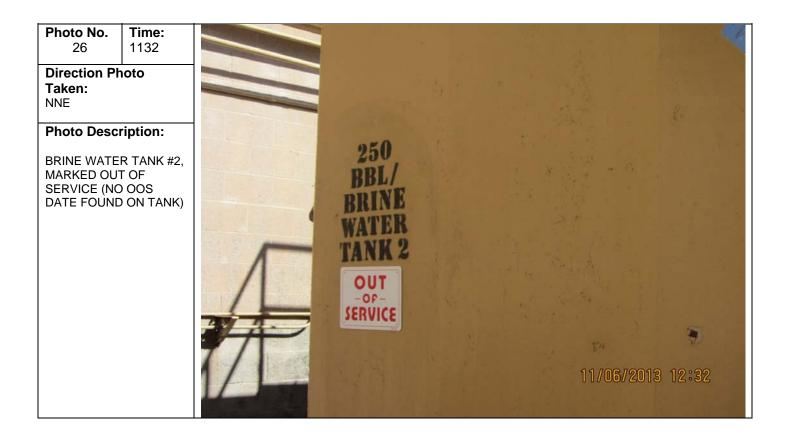






Photograph WITUL	ner:	-
Photo No. 25	Time: 1130	-
Direction P Taken: E	hoto	
Photo Desc	ription:	
BRINE WATE AT REAR, BF TANK #2 AT EACH MARK BBLS	RINE WATER RIGHT,	T










h otograpł ITUL	ner:	
h oto No. 29	Time: 1146	
noto Desc o OLD VEN BELED OL ERVICE, M ITH OOS D 25/13	ription: NT TANK JT OF ARKED	LUC SERVICE



Photographer:
WITULPhoto No.
31Time:
1147Direction Photo
Taken:
NWPhoto Description:

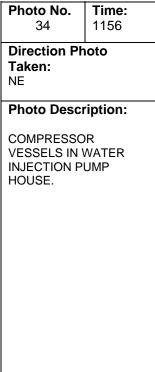
RAMP AT TANK FARM CONTAINMENT AREA; PIPING PROTECTED FROM VEHICLES BY METAL GUARDS





Photographer:WITULTime:
1155Photo No.
33Time:
1155Direction Photo
Taken:
NEPhoto Description:Photo Description:Pump IN WATER
INJECTION PUMP
HOUSE.







Photographer:
WITULPhoto No.
35Time:
1156Direction Photo
Taken:
NETime:
Taken:
NE

Photo Description:

VAPOR RECOVERY UNIT AT REAR, COMPRESSOR AT RIGHT, AND PIPING - IN WATER INJECTION PUMP HOUSE.





