US ERA ARCHIVE DOCUMENT



Lower Grasse River – looking upstream from the mouth



2001 Capping Pilot Study – cap material placement



2001 Capping Pilot Study – material staging area



Aerial view of 2001 Capping Pilot Study




2005 Remedial Options Pilot Study – near shore excavation



2005 Remedial Options Pilot Study – main channel dredging, debris removal, and water column monitoring



2005 Remedial Options Pilot Study – armor stone placement




Aerial view of 2005 Remedial Options Pilot Study



2006 Activated Carbon Pilot Study



2006 Activated Carbon Pilot Study - carbon tiller/mixer



Lower Grasse River – view from bridge



2007 Ice Breaking Demonstration Project - ice breaking efforts




Sediment Core Collection



Sediment core processing



Water column sampling



Electrofishing efforts



Lower Grasse River - view from boat