US ERA ARCHIVE DOCUMENT

Friday, April 15 10:15 a.m.–11:45 a.m.

Session 10: Predictive Modeling and Forecasting



Implementing Predictive Models: Practical Advice and New Tools

Adam Mednick, PhDUniversity of Wisconsin Sea Grant Institute


Abstract

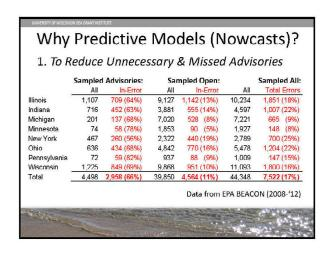
Over the past 5 years, the practice of developing and implementing predictive models at coastal beaches has increased several-fold, particularly in the Great Lakes. During the first 3 years of the Great Lakes Restoration Initiative (GLRI), the adoption of the U.S. Environmental Protection Agency's (EPA's) Virtual Beach decision-support software, among other tools for implementing operational nowcasts, expanded from a handful of sites to over 50 beaches. Whether this expansion will continue in the absence of centralized model-building services previously supported by GLRI remains to be seen. At issue is whether a typical local government (e.g., public health or parks department) can develop, operate, and/or maintain nowcast models without additional funding or specialized staff. Based on past experience and research, the presenter will argue that the answer is a conditional "yes" and will provide practical suggestions on how EPA and its state, local, and academic partners can overcome both real and perceived barriers, such as the lack of adequate data, technical know-how, clear decision criteria, managerial confidence, and time. The presentation will highlight issues relevant to marine beaches, where adoption to date has been minimal, and will conclude with an updated look at the suite of resources and tools being developed to make the process easier and more sustainable over time.

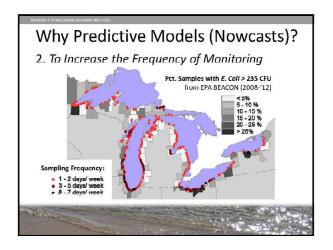
Biosketch

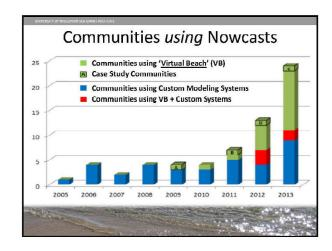
Dr. Adam Mednick is a postdoctoral fellow at the University of Wisconsin (UW) Sea Grant Institute. He received his bachelor of science degree in natural resources from the University of Minnesota, his master of forest science degree from Yale University, and his doctorate in urban and regional planning from UW-Madison. Dr. Mednick has worked in conservation policy and planning, spatial analysis, research, outreach, and education on a range of issues at the state, local, and national levels. Prior to joining UW Sea Grant in 2014, he worked for the National Parks and Conservation Association in Washington, DC; the New Jersey Conservation Foundation in Far Hills, New Jersey; and the Wisconsin Department of Natural Resources in Madison. Dr. Mednick is an elected member the Great Lakes Beach Association board of directors, a founding cochair of the Wisconsin Coastal Beaches Workgroup, and the manager of the Virtual Beach Users' Group. His current professional interests include how best to develop and deploy environmental data and modeling systems to the benefit of real-world decision making; and, more generally, how to make academic and government research more useful through collaboration and cooperative extension.











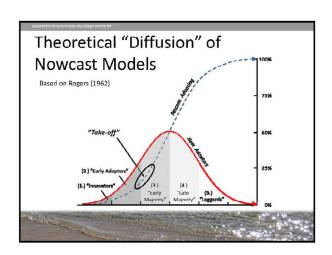
Case Study Communities

- Community A (The "Innovator" adopted 2009)
 - "The intent [is to] rely on Virtual Beach more fully, so we don't spend as much time and money on testing."
- Community B (The "Early Adopter" adopted 2011)


"We [experimented with] it year-to-year [to see] how well it performed... how many times it [was] right or wrong..."


- Community C (The "Early Majority" adopted 2013)
 - "I went to my Administration and said... 'There's some guy from Madison who's really pushing it and I've heard [another community] is using it'..."


From Mednick (2014)










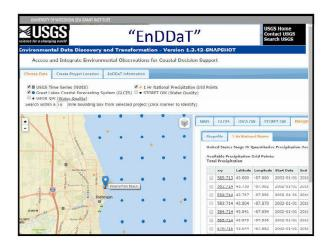


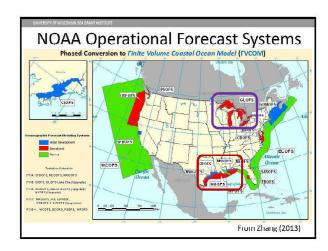


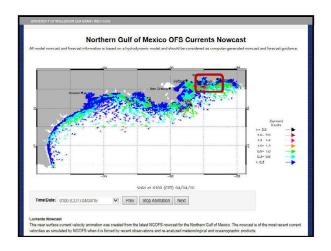













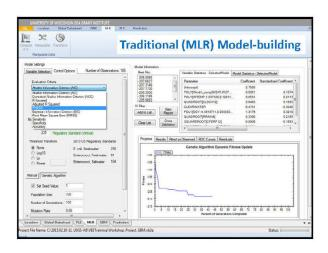


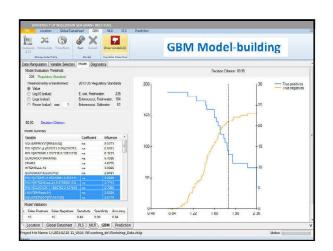


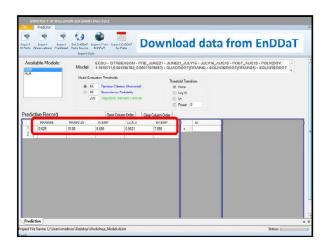





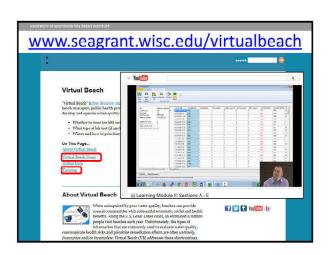







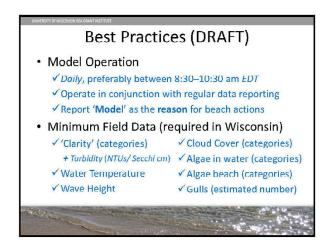




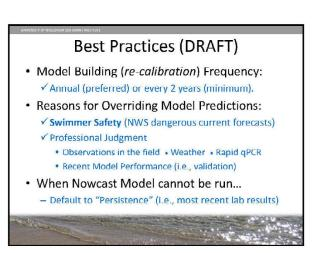


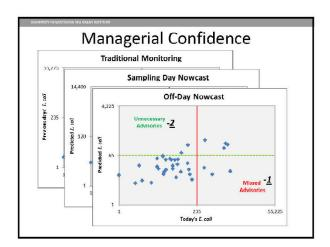






Best Practices (DRAFT) • Sampling Frequency ✓ 2 or more Samples per Week ✓ Less Frequent (?) for Year-Round beaches • Validation Frequency ✓ Every 1-2 Months ✓ Don't over-validate (1X/week) • Validation Metrics (Francy et al. 2013) ✓ 50% 'sensitivity' (correct advisories) and 90% 'specificity' (correct beach-open)









California Beach Water Quality Nowcasting

Leslie Griffin Heal the Bay

Abstract

Traditional beach management that uses concentrations of cultivatable fecal indicator bacteria (FIB) may lead to delayed notification of unsafe swimming conditions. Predictive, "Nowcast" models of beach water quality may help reduce beach management errors and enhance protection of public health. This study compared the performances of five different types of statistical, data-driven predictive models—multiple linear regression model, binary logistic regression model, partial least-squares regression model, artificial neural network, and classification tree—in predicting health advisories due to FIB contamination at 25 beaches along the California coastline. In total, over 700 models were developed and evaluated. Multiple linear regression with threshold tuning performed well, along with binary logistic regression with threshold tuning and classification trees. On average, models outperformed the current method based on day-old FIB concentrations by capturing 25% more poor water quality days while maintaining equivalent false negative results. Beaches with well-performing models usually have a rainfall/flow-related dominating factor affecting beach water quality, while beaches having a deteriorating water quality trend or low FIB exceedance rates are less likely to have a well-performing model. Based on the results of this study, we carried out a pilot study at three Californian beaches with beach managers in the summer of 2015 to use daily nowcasting for public notification of beach water quality. Due to the success of the pilot program, the State of California has funded the development of a Nowcasting system to provide daily

information to local beach managers in an effort to help inform public notification decisions for up to 25 separate beach locations over the next 3 years.

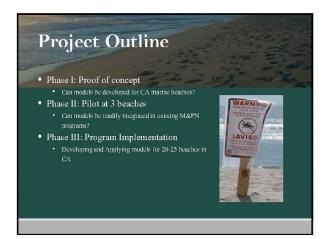
Biosketch

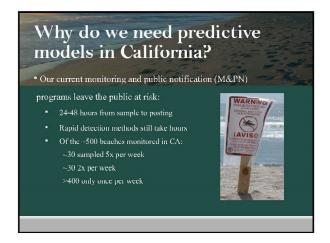
Ms. Leslie Griffin is the beach water quality scientist at the Los Angeles-based environmental organization, Heal the Bay. Native to the East Coast, she relocated across country to receive her bachelor and master of science degrees in environmental science with an emphasis in water quality from Loyola Marymount University. She worked on passive sampling of PAHs for 2 years while obtaining her master's degree. While pursuing her education, Ms. Griffin interned at Heal the Bay as an aquarist and a watershed educator. In 2015, she began working full time with the organization as the data analyst for the Beach Report Card program. Currently, Ms. Griffin manages the Beach Report Card program—working to ensure accurate and timely dissemination of weekly beach water quality info for over 600 locations along the West Coast, as well as implementing a daily predictive modeling—or "nowcasting" program for five beaches in Southern California.















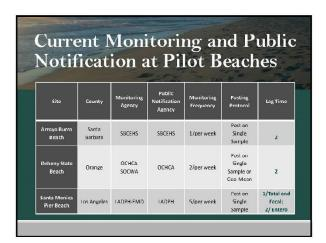











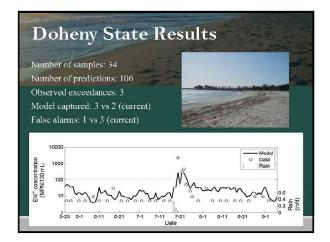




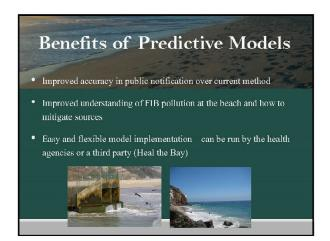












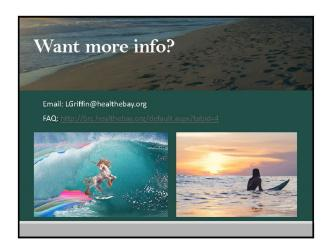
















Predictive Modeling and Forecasting of Water Quality at Recreational Beaches along Gulf of Mexico Coast

Zhiqiang DengLouisiana State University

Abstract

A series of predictive models has been developed by Louisiana State University for recreational beaches that have experienced frequent advisories over the past 10 years. The beaches used in the project, which was funded by the National Aeronautics and Space Administration (NASA), were Siesta Key Beach and Venice Beach in Florida, Orange Street Pier/Park Beach in Alabama, Harrison County Beach in Mississippi, Holly Beach in Louisiana, and Galveston Bay Beach and Corpus Christi Bay Beach in Texas. The models were constructed using an artificial neural networks toolbox in the MATLAB program and can predict either daily enterococci levels in beach waters or risks of water quality standard violations at a beach site as long as daily data are available for the environmental parameters (e.g., rainfall, salinity, temperature, wind, tide [or gage height], and solar radiation). Some models require less data and some of the data can be replaced with NASA satellite data. The models were able to explain 70–86% of the variations in observed enterococci levels or recreational water quality advisories issued by state beach monitoring programs. User manuals for state beach monitoring personnel explain how to use the models for real-time monitoring of recreational water quality. This presentation will provide an overview of the models and their performance in predicting water quality at the beaches. It is expected that the adoption and sustained use of the models will significantly improve the effectiveness of recreational water programs and provide better protection of public health in the Gulf of Mexico states and the nation.

Biosketch

Dr. Zhiqiang Deng is a professor of water resources engineering at Louisiana State University. He specializes in predicting and preventing the contamination of water bodies with high public health and economic impacts (primarily recreational beach waters, oyster harvesting waters, and rivers) through sensor network-based monitoring, watershed-based modeling, and sustainability-based mitigation. Dr. Deng has published over 50 refereed journal papers in those areas.



Using Probabilities of Enterococci Exceedance and Logistic Regression to Evaluate Long-Term Weekly Beach Monitoring Data

Jay Fleisher, PhDNova Southeastern University

Abstract

Recreational water quality surveillance involves comparing bacterial levels to set threshold values to determine beach closure. Bacterial levels can be predicted through models which are traditionally based on multiple linear regression. The objective of this study was to evaluate exceedance probabilities—as opposed to bacterial levels—as an alternate method to express beach risk. Data were incorporated into a logistic regression to identify environmental parameters most closely correlated with exceedance probabilities. The analysis was based on 7,422 historical sample data points from the years 2000–2010 for 15 beach sample sites in south Florida. Probability analyses showed which beaches in the data set were most susceptible to exceedances. No yearly trends were observed nor were any relationships to monthly rainfall or hurricanes apparent. Results from logistic regression analyses found that among the environmental parameters evaluated, tide was most closely associated with exceedances, with exceedances 2.475 times more likely to occur at high tide than at low tide. The logistic regression methodology proved useful for predicting future exceedances at a beach location in terms of probability and modeling water quality environmental parameters with dependence on a binary response. Beach managers can use this methodology for allocating resources when sampling more than one beach.

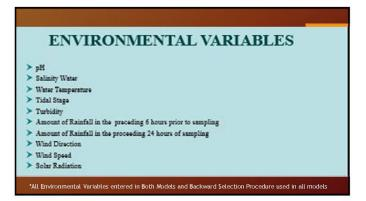
Biosketch

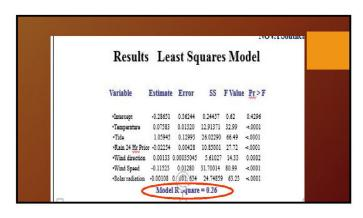
Dr. Jay Fleisher received his bachelor of science degree in environmental health science and master of science degree in environmental science from the City University of New York, his master of science degree in epidemiology from Columbia University's School of Public Health, and his doctorate in environmental epidemiology/biostatistics from the Institute of Environmental Medicine, New York University. Dr. Fleisher holds faculty positions at Florida's Nova Southeastern University and University of Miami. Dr. Fleisher's research interests are in the fields of chronic and infectious illnesses. He has focused his research efforts on the health effects of exposure to waters contaminated with domestic sewage, indicator organism variability, indicator organism-pathogen relationships, risk assessment, statistical water quality sampling protocols, assessing compliance, setting of microbial water quality standards, population health burden assessment, risk perception, and risk vs. current standards. Dr. Fleisher has advised numerous international committees, organizations, and government agencies on various aspects of these recreational water quality issues. In addition, he has authored over 70 peer-reviewed publications and six book chapters.

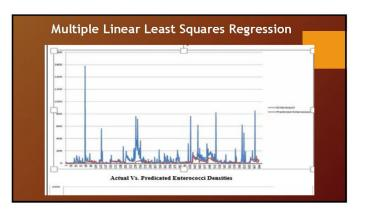


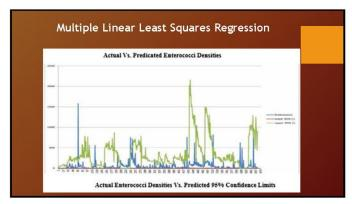






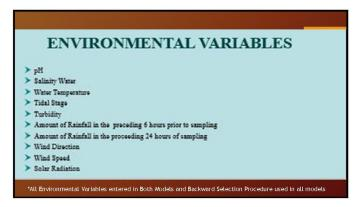






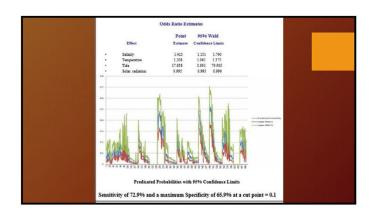






Results Logistic Regression Above or Below Single Sample Criteria

	Parameter		Standard		Wald	
•		DF	Estimate	Error	Chi-Square	Pr > ChiSq
	Intercept	1	-19.1244	4.9439	14.9637	0.0001
•	Salinity	1	0.3526	0.1170	9.0784	0.0026
	Temperature	1	0.1886	0.0663	8.1041	0.0044
	Tide	1	2.8824	0.7645	14.2163	0.0002
٠	Solar radiation	1	-0.00530	0.000860	38.0301	<.0001




Our Best Multiple Least Squares Regression was computed with a R Square value of 0.26, while the Multiple Logistic Regression Model yielded a maximum Sensitivity of 72.9% and a maximum Specificity of 65.9% at a cut point = 0.1. A backward selection routine was used in both the Logistic and Least Squares Model.

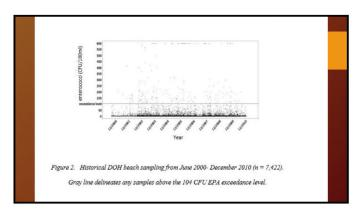


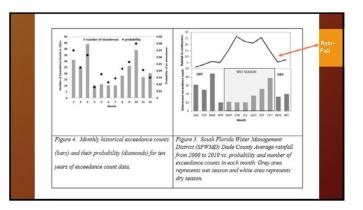


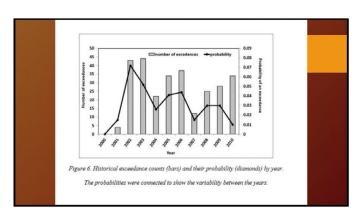


Used Different Data than Previous • 7,422 Samples analyzed • Data from 2000-2010 • Data from 13 South Florida Beaches

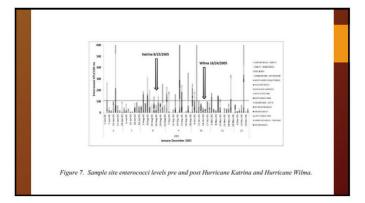















Analysis identified which beaches were most susceptible to exceedances
 Logistic regression proved useful for predicting the probability of an exceedance
 Tide was most closely associated with exceedance
 Results can be used to allocated beach sampling resources

Odds Ratio Estimates

Effect Point Estimate 95% Wald

Confidence Limits

Tidal Conditions 1 vs 3 2.475 1.661 3.687

Tidal Conditions 2 vs 3 1.252 0.866 1.811

Table 1: Odds ratio estimates between tidal conditions as computed from Logistic Regression. Tidal conditions as reported by the FDOH are coded as 1 = High Tide, 2 = Slack Tide, and 3 = Low Tide.





Development of a Predictive Spatial Model to Understand the Connection between Rainfall Events and Beach Water Quality

Lance Larson, PhDNatural Resources Defense Council

Abstract

Throughout coastal portions of the United States, rainfall events are physical mechanisms that deliver various urban and rural pollutants to coastal waterways, threatening human and ecosystem health. The objective of this research was to correlate historical beach water quality exceedances to rainfall events. We developed a spatial and temporal beach water quality exceedance model, which queries a database consisting of water quality sample results collected over a 10-year period (2005-2014) at over 8,000 U.S. beaches in 30 states. The model consists of a series of dynamic database queries based on a set of user-defined input parameters. In the database, each water quality sample record is associated with precipitation totals recorded on the sample collection date, as well as for each of the 3 days prior to that sample date, as measured by the nearest weather station submitting data to the National Oceanic and Atmospheric Administration's Quality Controlled Local Climatological Data (QCLCD). Our results suggest a strong connection at the national, state, county, and beach scale between increased rainfall events and beach exceedance occurrences. For example, at the national level, the failure rate increased from 9% to 21% when a rainfall event greater than 0.5 inches was observed within 10 miles within 1 day. Other states and counties observed disproportionate changes in exceedance failure rates. Our model aims to significantly increase our understanding of rainfall influences on beach water quality throughout the United States, improve water quality sampling frequencies and planning,

and examine the effectiveness of implementing watershed pollution reduction strategies.

Biosketch

Dr. Lance Larson is a science center fellow with the Natural Resources Defense Council in Washington, DC. He earned a bachelor of science degree in environmental engineering from the California Polytechnic State University in San Luis Obispo (2008) and a master of science degree from the South Dakota School of Mines and Technology (2010). Dr. Larson received a dual doctorate in environmental engineering and biogeochemistry from Pennsylvania State University (2013). His graduate research focused on acid mine drainage, arsenic and uranium fate and transport, and biogeochemical interactions between surface and groundwater. Dr. Larson currently is working with the Land and Wildlife, Nuclear, and Water programs to protect U.S. water resources.



Question & Answer Session

Comment 1

(Unknown): For Lance [Larson]. Good database and good work—I am glad you put in the lag times which are so important in rivers and runoff, and also the saturation of the soil which affects the effect of rainfall. When you have a 0.9-inch rain event, we consider the storm surge as well as the amount. It's interesting to take that into account.

Answer 1

Lance Larson: This work raises many more questions than answers. We can use it to build in other things like that.

Question 2

(Unknown): For Lance [Larson]. How did you make sure the rainfall is in the right area and not in another watershed?

Answer 2

Lance Larson: You could decrease that distance, so 10 miles would be your threshold. Within that, it picks it up. It's the threshold cutoff. If we can find the nearest location, we do. We can run them again at different locations. We did a sensitivity analysis as well.

Answer 2 (follow-up)

Adam Mednick: You said the magic word, "tide," which is very important for incorporating into models. Also exceedance. In the best practices document we are putting out it's about probability. One use for VB [Virtual Beach] and modeling is figuring out when whether and how to test. Glad Jay [Fleisher; made that point during his presentation.

Answer 2 (follow-up)

Mike Cyterski: In terms of Virtual Beach, I'd like to add some other tools, like logistical regressions and neural nets, and lasso regression (where you minimize the number of variables that you use in your regression).